

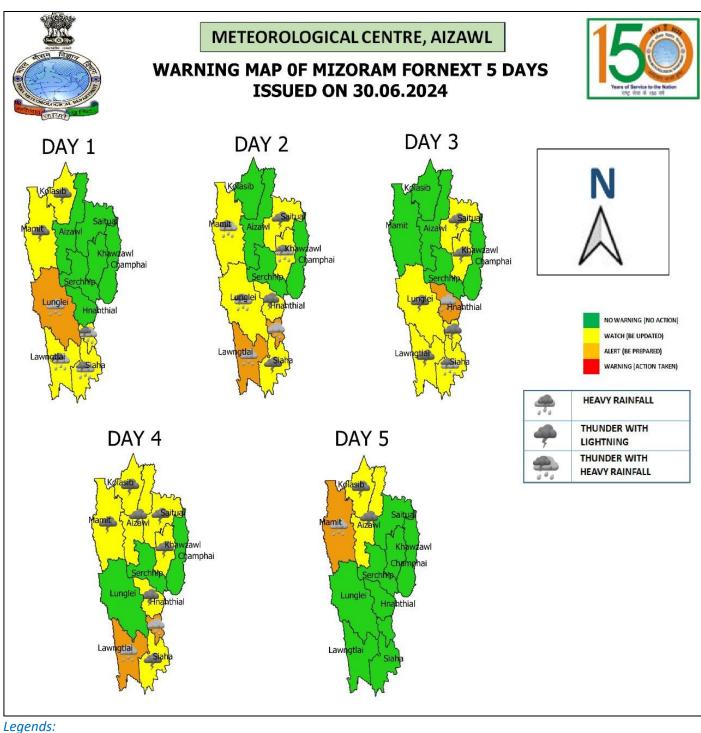
Govt. of India / भारत सरकार Ministry of Earth Sciences / पृथ्वी विज्ञान मंत्रालय India Meteorological Department / भारत मौसम विज्ञान विभाग Regional Meteorological Centre, Guwahati /क्षेत्रीय मौसम केंद्र,गुवाहाटी Meteorological Centre, Aizawl / मौसम केंद्र, आइजोल Aizawl-796017/ आइजोल- 796017



Date: 30-06-2024 IMPACT BASED FORECAST TIME:1700HRS

SUB: Heavy to Very Heavy rainfall activity over some places in Mizoram during 30th June to 4th July.

Date	Forecast & Warning Based on 0830IST	Place	Impact Expected	Action Suggested
30.06.2024 to 01.07.2024	Very heavy rainfall very likely at isolated places	Lunglei	Ocassional reduction in visibility due to heavy rainfall. Landslides/ landslips may occur. Temporary Blockade of roads due to landslides/ landslips. Possibility of flash flood.	Avoid going to areas that face landslides/ landslips problem often. Avoid staying in vulnerable structures.
	Thunderstorm with lightning and heavy rain very likely at isolated places	Lawngtalai Saiha		
	Thunderstorm with lightning very likely at isolated places	Mamit Kolasib		
01.07.2024 to 02.07.2024	Very heavy rainfall very likely at isolated places	Lawngtalai		
	Thunderstorm with lightning and heavy rain very likely at isolated places	Mamit Lunglei Khawzawl		
	Thunderstorm with lightning very likely at isolated places	Saiha Saitul Hnahthial		
02.07.2024 to 03.07.2024	Very heavy rainfall very likely at isolated places	Hnahthial		
	Thunderstorm with lightning and heavy rain very likely at isolated places	Saiha		
	Thunderstorm with lightning very likely at isolated places	Lunglei Lawngtalai Saitul Khawzawl		
03.07.2024 to 04.07.2024	Very heavy rainfall very likely at isolated places	Lawngtalai	very heavy rainfall.	Follow any traffic
	Thunderstorm with lightning very likely at isolated places	Mamit Kolasib Aizawl Saiha Saitul Khawzawl Hnahthial	Damage to road due to landslides. Possibilities of damage to Vulnerable structures.	advisories if any. Be updated.
04.07.2024 to 05.07.2024	Very heavy rainfall very likely at isolated places	Mamit		
	Thunderstorm with lightning very likely at isolated places	Kolasib Aizawl		



Green: No Warning Yelow: Be Updated Orange: Be Prepared Red:Take Action

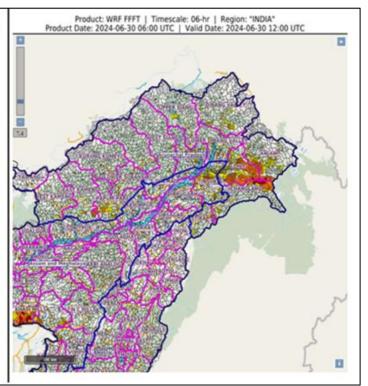
Probability of Occurrence(%): Unlikely<25%; Likely:25-50%; Very Likely:50-75%; Most Likely:75-100%

Persistent Flash Flood Threat (PFFT) till 1730 IST of 30-06-2024:

Low to Moderate flash flood threat likely over few watersheds & neighbourhoods of following Met Sub-divisions during next 6 hours.

Arunachal Pradesh – Lohit, Anjaw,
Changlang, Lower Subansiri, Papum Pare,
West Siang and Kurung Kumey Districts.

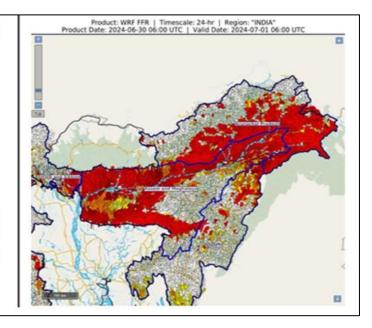
Assam and Meghalaya – Dibrugarh, Deemaji,
and Tinsukhiya districts
Surface runoff/ Inundation may occur at some
fully saturated soils & low-lying areas over AoC
as shown in map due to expected rainfall
occurrence in next 6 hours.



24 hours Outlook for the Flash Flood Risk (FFR) till 1130 IST of 01-07-2024:

Moderate flash flood risk likely over few watersheds & neighbourhoods of Arunachal Pradesh & adjoining Assam & Meghalaya Met Sub-divisions during next 24 hours.

Surface runoff/ Inundation may occur at some fully saturated soils & low-lying areas over AoC as shown in map due to expected rainfall occurrence in next 24 hours.



Heavy Rain: 64.5-115.5 mm/day, Very Heavy Rain: 115.6-204.4 mm/day, Extremely Heavy Rain: >204.5 mm/day Spatial Distribution: Isolated(≤25% of stations gets rain), scattered or at a few places (26to 50% of stations gets rain), at many places or fairly widespread (51-75% of stations gets rain) and atmost places or widespread (>75% of stations gets rain)

For Detailed weather forecast & warnings, kindly visit MC Aizawl site: https://mausam.imd.gov.in/aizawl/
Phone: 0389-2573272

Email: aizawlmetcentre@gmail.com

++++

Kindly download and use "Mausam" App for location specific forecast and warning "Meghdoot" App for Agromet advisory and "Damini" App for Lightning warning

++++