

# India Meteorological Department (Ministry of Earth Sciences)

### **BULLETIN NO. 28 (BOB/09/2022)**

TIME OF ISSUE: 1915 HOURS IST DATED: 10.12.2022

FROM: INDIA METEOROLOGICAL DEPARTMENT (FAX NO. 24643965/24699216/24623220)

TO: CONTROL ROOM, NDM, MINISTRY OF HOME AFFAIRS (FAX.NO. 23093750)

**CONTROL ROOM NDMA (FAX.NO. 26701729)** 

**CABINET SECRETARIAT (FAX.NO.23012284, 23018638)** 

PS TO HON'BLE MINISTER FOR S & T AND EARTH SCIENCES (FAX NO.23316745)

SECRETARY, MOES (FAX NO. 24629777)

H.Q. (INTEGRATED DEFENCE STAFF AND CDS) (FAX NO. 23005137/23005147)

**DIRECTOR GENERAL, DOORDARSHAN (23385843)** 

**DIRECTOR GENERAL, AIR (23421105, 23421219)** 

**PIB MOES (FAX NO. 23389042)** 

**UNI (FAX NO. 23355841)** 

D.G. NATIONAL DISASTER RESPONSE FORCE (NDRF) (FAX NO. 26105912, 2436 3260)

**DIRECTOR, PUNCTUALITY, INDIAN RAILWAYS (FAX NO. 23388503)** 

CHIEF SECRETARY, ANDAMAN & NICOBAR ISLANDS (FAX NO. 03192-232656)

CHIEF SECRETARY, GOVT. WEST BENGAL (FAX NO. 033-22144328)

CHIEF SECRETARY, GOVT. OF ODISHA (FAX NO. 0674 -2536660)

CHIEF SECRETARY, GOVT. OF ANDHRA PRADESH (FAX NO. 0863-2441029, 08645-246600)

CHIEF SECRETARY, GOVT. OF TAMIL NADU (FAX NO. 044-25672304)

CHIEF SECRETARY, GOVT. OF PUDUCHERRY (FAX NO. 0413-2337575, 2334145)

CHIEF SECRETARY, GOVT. OF KARNATAK (FAX NO. 080-22258913)

Sub.: Depression (remnant of the cyclonic storm "Mandous" pronounced as "Man-Dous") weakened into a Well Marked Low Pressure Area over north interior Tamil Nadu and neighbourhood

The Depression (remnant of the cyclonic storm "Mandous" pronounced as "Man-Dous") over north Tamil Nadu moved nearly west-southwestwards during past 06 hours, weakened further and lay as a Well Marked Low Pressure Area over north interior Tamil Nadu and neighbourhood at 1730 hours IST of today, the 10<sup>th</sup> December 2022. It is very likely to move nearly west-southwestwards and weaken gradually further.

#### Warnings:

## (i) Rainfall (warning graphics enclosed)

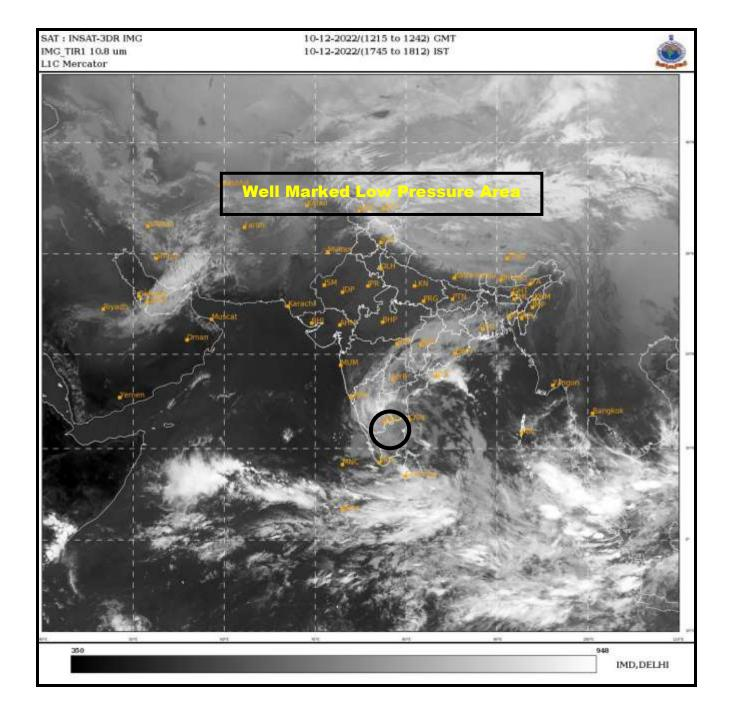
❖ 10<sup>th</sup> December:- Light to moderate rainfall at most places with heavy to very heavy rainfall at isolated places likely over Rayalaseema, north Tamil Nadu and south interior Karnataka.

This is the last bulletin in association with the system. However regular weather bulletins shall continue from the respective Meteorological Centres and National Weather Forecasting Centre (NWFC), New Delhi, India Meteorological Department.

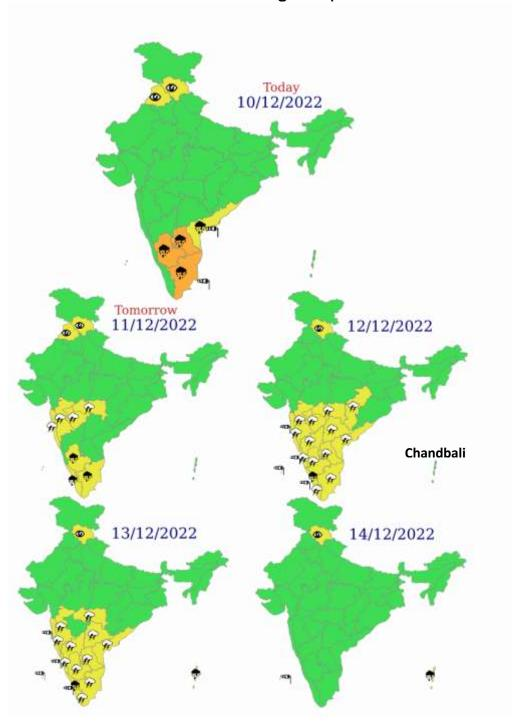
(SHOBHIT KATIYAR)

Scientist C, Cyclone Warning Division, New Delhi

Copy to: ACWC Kolkata/ ACWC Chennai/ CWC Bhubaneswar/CWCVisakhapatnam/MO Port Blair



# Multi hazard Warning Graphics



*LEGEND*: Spatial rainfall distribution: Isolated: <25%, A few: 26-50%, Many: 51-75%, Most: 76-100% Rainfall amount (mm): Heavy rain: 64.5 – 115.5, Very heavy rain: 115.6 – 204.4, Extremely heavy rain: 204.5 or more.





OBSERVED TRACK OF 'WELL MARKED LOW PRESSURE AREA' REMNANT OF CYCLONIC STORM 'MANDOUS' OVER NORTH INTERIOR TAMILNADU BASED ON 1200 UTC OF 10<sup>th</sup> DECEMBER, 2022.



DATE/TIME IN UTC IST=UTC + 0530

L: LOW PRESSURE AREA

WML: WELL MARKED LOW PRESSURE AREA

D: DEPRESSION (17-27 KT)

DD: DEEP DEPRESSION (28-33 KT)

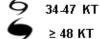
CS: CYCLONIC STORM (34.47 KT) SCS: SEVERE CYCLONIC STORM (48.63KT)

VSCS: VERY SEVERE CYCLONIC STORM (64-89 KT)

ESCS: EXTREMELY SEVERE CYCLONIC STORM (90-119 KT)

SuCS: SUPER CYCLONIC STORM € 120 KT)









CONE OF UNCERTAINTY