



REGIONAL SPECIALISED METEOROLOGICAL CENTRE-TROPICAL CYCLONES, NEW DELHI TROPICAL CYCLONE ADVISORY NO. 5

#### DEMS-RSMC TROPICAL CYCLONES NEW DELHI DATED 11.05.2023

FROM: RSMC -TROPICAL CYCLONES, NEW DELHI

TO: STORM WARNING CENTRE, NAYPYI TAW (MYANMAR) STORM WARNING CENTRE, BANGKOK (THAILAND) STORM WARNING CENTRE, COLOMBO (SRILANKA) STORM WARNING CENTRE, DHAKA (BANGLADESH) STORM WARNING CENTRE, KARACHI (PAKISTAN) METEOROLOGICAL OFFICE, MALE (MALDIVES) OMAN METEOROLOGICAL DEPARTMENT, MUSCAT (THROUGH RTH JEDDAH) YEMEN METEOROLOGICAL SERVICES, REPUBLIC OF YEMEN (THROUGH RTH JEDDAH) NATIONAL CENTRE FOR METEOROLOGY, UAE (THROUGH RTH JEDDAH) PRESIDENCY OF METEOROLOGY AND ENVIRONMENT, SAUDI ARABIA (THROUGH RTH JEDDAH) IRAN METEOROLOGICAL ORGANISATION, (THROUGH RTH JEDDAH) QATAR METEOROLOGICAL DEPARTMENT (THROUGH RTH JEDDAH)

## TROPICAL CYCLONE ADVISORY NO. 5 FOR NORTH INDIAN OCEAN (THE BAY OF BENGAL AND ARABIAN SEA) VALID FOR NEXT 120 HOURS ISSUED AT 1500 UTC OF 11.05.2023 BASED ON 1200 UTC OF 11.05.2023

## SUBJECT: CYCLONIC STORM "MOCHA" PRONOUNCED AS "MOKHA" INTENSIFIED INTO A SEVERE CYCLONIC STORM OVER SOUTHEAST BAY OF BENGAL

THE CYCLONIC STORM "MOCHA" PRONOUNCED AS "MOKHA" OVER SOUTHEAST BAY OF BENGAL MOVED NORTHWARDS WITH A SPEED OF 11 KMPH DURING PAST 06 HOURS, INTENSIFIED INTO A SEVERE CYCLONIC STORM AND LAY CENTERED AT 1200 UTC OF TODAY, THE 11TH MAY 2023 OVER THE SAME REGION NEAR LATITUDE 12.2°N AND LONGITUDE 88.0°E, ABOUT 520 KM WEST OF PORT BLAIR, 1100 KM SOUTH-SOUTHWEST OF COX'S BAZAR (BANGLADESH, 41992) AND 1020 KM SOUTH-SOUTHWEST OF SITTWE (MYANMAR, 48062).

IT IS VERY LIKELY TO MOVE NEARLY NORTHWARDS DURING NEXT 12 HOURS AND INTENSIFY INTO A VERY SEVERE CYCLONIC STORM AROUND 0000 UTC OF 12TH MAY MORNING OVER CENTRAL BAY OF BENGAL. THEREAFTER, IT IS LIKELY TO RECURVE GRADUALLY AND MOVE NORTH-NORTHEASTWARDS WITH FURTHER INTENSIFICATION. IT IS LIKELY TO CROSS SOUTHEAST BANGLADESH AND NORTH MYANMAR COASTS BETWEEN COX'S BAZAR (BANGLADESH, 41992) AND KYAUKPYU (MYANMAR, 48071), CLOSE TO SITTWE (MYANMAR, 48062) AROUND 0600 UTC OF 14TH MAY, 2023 AS A VERY SEVERE CYCLONIC STORM WITH MAXIMUM SUSTAINED WIND SPEED OF 150-160 KMPH GUSTING TO 175 KMPH.

#### FORECAST TRACK AND INTENSITY ARE GIVEN BELOW:

DATE/TIME		MAXIMUM SUSTAINED SURFAC	CATEGORY OF CYCLONIC
(UTC)	LAT. ⁰N/ LONG. ⁰E	WIND SPEED (KMPH)	DISTURBANCE
11.05.23/1200	12.2/88.0	85-95 GUSTING TO 105	SEVERE CYCLONIC STORM
11.05.23/1800	12.6/88.0	95-105 GUSTING TO 115	SEVERE CYCLONIC STORM
12.05.23/0000	13.1/88.1	115-125 GUSTING TO 135	VERY SEVERE CYCLONIC STORM
12.05.23/0600	13.8/88.3	125-135 GUSTING TO 150	VERY SEVERE CYCLONIC STORM
12.05.23/1200	14.5/88.6	135-145 GUSTING TO 160	VERY SEVERE CYCLONIC STORM
13.05.23/0000	15.9/89.4	145-155 GUSTING TO 170	VERY SEVERE CYCLONIC STORM
13.05.23/1200	17.5/90.5	150-160 GUSTING TO 175	VERY SEVERE CYCLONIC STORM
14.05.23/0000	19.1/91.9	150-160 GUSTING TO 175	VERY SEVERE CYCLONIC STORM
14.05.23/1200	21.3/93.7	105-115 GUSTING TO 125	SEVERE CYCLONIC STORM
15.05.23/0000	23.6/95.5	55-65 GUSTING TO 75	DEEP DEPRESSION

THE MAXIMUM SUSTAINED SURFACE WIND SPEED IS 50 KNOTS GUSTING TO 60 KNOTS. THE ESTIMATED CENTRAL PRESSURE IS ABOUT 994 HPA. SEA CONDITION IS HIGHT TO VERY HIGH OVER SOUTHEAST & ADJOINING EASTCENTRAL BAY OF BENGAL AND ADJOINING AREAS OF ANDAMAN SEA.

AS PER SATELLITE IMAGERY, INTENSITY IS T3.0. CLOUDS ASSOCIATED WITH THE SYSTEM ARE ORGANISED IN CURVED BAND PATTERN. ASSOCIATED BROKEN LOW/MED CLOUDS WITH EMBEDDED INTENSE TO VERY INTENSE CONVECTION LAY OVER SOUTH BAY OF BENGAL BETWEEN LATITUDE 5.5N TO 18.0N AND LONG 80.0E TO 92.0E. MINIMUM CLOUD TOP TEMPERATURE (CTT) IS MINUS 93 DEG CELSIUS.

AT 1200 UTC A SHIP NEAR 5.4°N/89.0°E REPORTED MEAN SEA LEVEL PRESSURE OF 1006.5 HPA AND MAXIMUM SUSTAINED WIND SPEED OF 240<sup>0</sup>/26 KTS.

## STORM SURGE GUIDANCE (GRAPHICS ATTACHED) FOR NORTH MYANMAR AND ADJOINING SOUTHEAST BANGLADESH COASTS:

STORM SURGE WITH HEIGHT OF ABOUT 2.0-2.5 M ABOVE THE ASTRONOMICAL TIDE IS LIKELY TO INUNDATE LOW LYING AREAS OF NORTH MYANMAR AND ADJOINING SOUTHEAST BANGLADESH COASTS DURING THE TIME OF LANDFALL.

## **REMARKS:**

THE TROPICAL CYCLONE HEAT POTENTIAL (TCHP) IS MORE THAN 100 KJ/CM<sup>2</sup> OVER MAJOR PARTS OF SOUTHEAST AND CENTRAL BAY OF BENGAL (BOB). IT IS INDICATING DECREASING TENDENCY ABOUT 60-70 KJ/CM2 ALONG MYANMAR COAST. SEA SURFACE TEMPERATURE (SST) IS AROUND 30°C OVER SOUTHEAST BOB. IT IS SLIGHTLY HIGHER OVER EASTCENTRAL BOB AROUND 31°C AND LESS OFF MYANMAR COAST. THE SEA CONDITIONS OVER BOB ARE ALSO CONDUCIVE FOR FURTHER INTENSIFICATION OF SYSTEM OVER EASTCENTRAL BOB. TOTAL PRECIPITABLE WATER IMAGERY (TPW) INDICATES WARM MOIST AIR INCURSION INTO THE SYSTEM AREA FROM SOUTH.


CONSIDERING THE ENVIRONMENTAL CONDITIONS, THE LOW LEVEL VORTICITY AT 850 HPA IS AROUND 200X10<sup>-6</sup>S<sup>-1</sup> TO THE SOUTH OF THE SYSTEM CENTRE WITH VERTICAL EXTENSION UPTO 200 HPA LEVELS. LOW LEVEL CONVERGENCE IS AROUND 30 X10<sup>-5</sup> S<sup>-1</sup> TO THE SOUTH-SOUTHWEST OF THE SYSTEM CENTER. UPPER LEVEL DIVERGENCE IS ABOUT 30X10<sup>-5</sup>S<sup>-1</sup> TO THE SOUTH AND ANOTHER ZONE OF 30X10<sup>-5</sup>S<sup>-1</sup> TO THE SOUTHWEST OF THE SYSTEM CENTER. THE VERTICAL WIND SHEAR IS MODRATE (15-20 KNOTS) OVER THE SYSTEM AREA. STRONG POLEWARD AND EQUATORWARD OUTFLOW IS SEEN. HIGHER SEA SURFACE TEMPERATURE, POLEWARD & EQUATORWARD OUTFLOW AND MODERATE WIND SHEAR ARE FAVOURABLE CONDITIONS FOR FURTHER INTENSIFICATION OF THE SYSTEM. THE SYSTEM IS LYING IN THE PERIPHERY OF UPPER TROPOSPHERIC RIDGE NEAR 17.5 N IN ASSOCIATION WITH ANTI-CYCLONIC CIRCULATION OVER EASTCENTRAL BOB. THE

SYSTEM IS EXPECTED TO MOVE INITIALLY NORTHWARDS DURING NEXT 12 HOURS AND NORTH-NORTHEASTWARDS THEREAFTER. ONCE IT CROSSES 15.0N, IT WILL GRADUALLY RECURVE NORTH-NORTHEASTWARDS, TOWARDS MYANMAR-BANGLADESH COASTS.

GUIDANCE FROM VARIOUS NUMERICAL MODELS INCLUDING IMD GFS, NCEP GFS, ECMWF, NCUM, UKMO AND IMD MME ARE NOW CONSISTENT WRT TRACK AND LANDFALL POINT. CURRENT MODEL GUIDANCE IS NOT INDICATING WEAKENING OF THE SYSTEM BEFORE LANDFALL. IMD GFS IS INDICATING LANDFALL AROUND 14/0600 UTC NEAR 20.0N/93.6E. ECMWF IS INDICATING LANDFALL AROUND 14/0900 UTC NEAR 20.5N/92.2E. IMD MME IS INDICATING LANDFALL AROUND 14/1000 UTC NEAR 20.2N/92.9E.

IT IS CONCLUDED THAT THE SEVERE CYCLONIC STORM "MOCHA" OVER SOUTHEAST BAY OF BENGAL IS VERY LIKELY TO MOVE NEARLY NORTHWARDS DURING NEXT 12 HOURS AND GRADUALLY INTENSIFY INTO A VERY SEVERE CYCLONIC STORM AROUND 0000 UTC OF 12TH MAY OVER CENTRAL BAY OF BENGAL. THEREAFTER, IT IS LIKELY TO RECURVE GRADUALLY AND MOVE NORTH-NORTHEASTWARDS WITH FURTHER INTENSIFICATION. IT IS LIKELY TO CROSS SOUTHEAST BANGLADESH AND NORTH MYANMAR COASTS BETWEEN COX'S BAZAR (BANGLADESH, 41992) AND KYAUKPYU (MYANMAR, 48071), CLOSE TO SITTWE (MYANMAR, 48062) AROUND 0600 UTC OF 14TH MAY, 2023 AS A VERY SEVERE CYCLONIC STORM WITH MAXIMUM SUSTAINED WIND SPEED OF 150-160 KMPH GUSTING TO 175 KMPH.

> (R.K. JENAMANI) SCIENTIST-G RSMC NEW DELHI

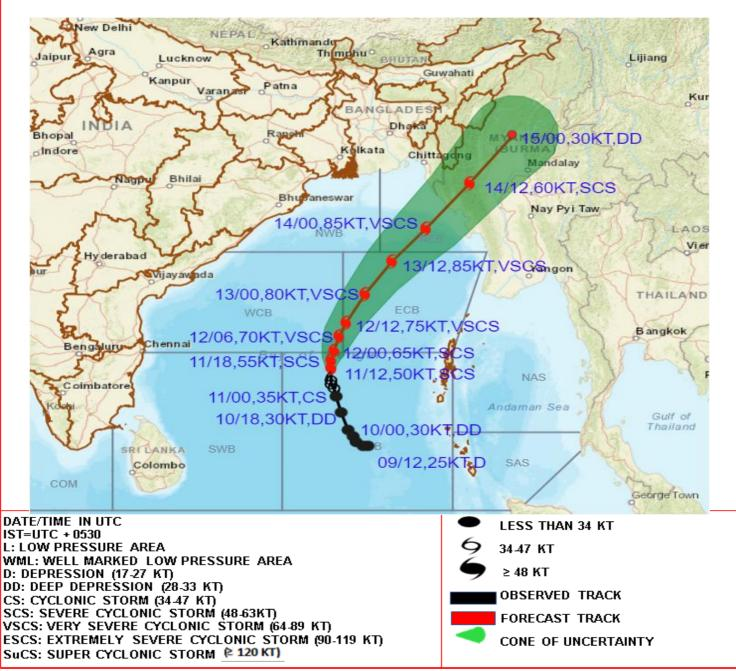


Cloud distribution: (a) Isolated: <25%, Scattered:25-50%, Broken: 51-75%, Solid:>75%, Convection Intensity: (a) Weak: Cloud Top Temperature (CTT) >-25°C, (b) Moderate: CTT: - 25°C to -40°C, (c) Intense: CTT: - 41°C to -70°C and (d) Very Intense: : Less than -70°C PROBABILITY OF CYCLOGENESIS (FORMATION OF DEPRESSION): NIL: 0%, LOW: 1-33%, , MODERATE: 34-66% AND HIGH: 67-100% This is a guidance Bulletin for WMO/ESCAP Panel Member countries. Visit respective National websites for Country specific Bulletins

IMG\_TIR1\_TEMP 10.8 um



## OBSERVED AND FORECAST TRACK ALONGWITH CONE OF UNCERTAINITY OF SEVERE CYCLONE MOCHA OVER SOUTHEAST BAY OF BENGAL BASED ON 1200 UTC (1730 IST) OF 11<sup>TH</sup> MAY 2023.





50-63 (92-117)

≥ 64 (≥118)

# OBSERVED AND FORECAST TRACK ALONGWITH QUADRANT WIND DISTRIBUTION OF SEVERE CYCLONE MOCHA OVER SOUTHEAST BAY OF BENGAL BASED ON 1200 UTC (1730 IST) OF $11^{TH}$ MAY 2023.

Bhopal INDIA Indore Nagpu Hyderabad	Patna BAING Ragen Bhilai Bhuraneswar 14/00,85KT,VSCS MCE 13/00,80KT,VSCS 12/0 11/18,55KT,SCS 12/0 11/18,55KT,SCS 12/0 11/12 11/00,35KT,CS 10/18,30KT,DD 10/ B	Lijiang Guwahati Guwahati Guwahati Guwahati Chittagding Chittagd			
DATE/TIME IN UTC IST=UTC + 0530 L: LOW PRESSURE AREA WML: WELL MARKED LOW PRESSURE AREA D: DEPRESSION (17-27 KT) DD: DEEP DEPRESSION (28-33 KT) CS: CYCLONIC STORM (34-47 KT) SCS: SEVERE CYCLONIC STORM (48-63KT) VSCS: VERY SEVERE CYCLONIC STORM (64-89 KT) ESCS: EXTREMELY SEVERE CYCLONIC STORM (90-119 KT) SuCS: SUPER CYCLONIC STORM ( $\geq$ 120 KT) $\leq 120 \text{ KT}$ $\leq 120 \text{ KT}$					
IMPACT OVER THE SEA					
MSW (knot/kmph)					
28-33 (52-61)	Very rough seas Total suspension of fishing operations				
34-49 (62-91)	High to very high seas	Total suspension of fishing operations			
34-43 (02-31)	right to very high seas	Total suspension of fishing operations			

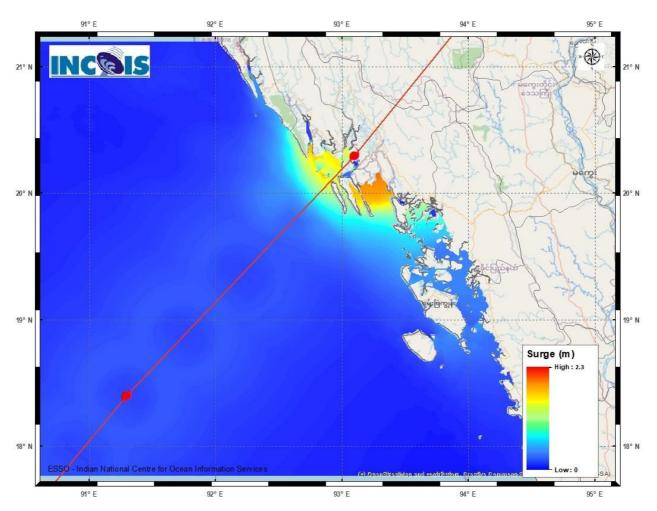
Cloud distribution: (a) Isolated: <25%, Scattered:25-50%, Broken: 51-75%, Solid:>75%, Convection Intensity: (a) Weak: Cloud Top Temperature (CTT) >-25°C, (b) Moderate: CTT: - 25°C to -40°C, (c) Intense: CTT: - 41°C to -70°C and (d) Very Intense: : Less than -70°C PROBABILITY OF CYCLOGENESIS (FORMATION OF DEPRESSION): NIL: 0%, LOW: 1-33%, , MODERATE: 34-66% AND HIGH: 67-100% This is a guidance Bulletin for WMO/ESCAP Panel Member countries. Visit respective National websites for Country specific Bulletins

Total suspension of fishing operations

Total suspension of fishing operations

Very high seas

Phenomenal



## Storm Surge Warning Graphics

